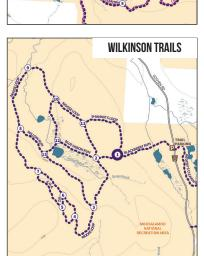
	_	_	_	_	_	_	_	
Horseshoe	1.1	/		/	/		/	Concurrent with Catamount Trail
Keewaydin East	2.0	/		/				Connector trail
Leicester Hollow	4.7	/	/	/				Ravine for the ecology-lover
Minnie Baker	1.0	/	/	/	/	/	/	Access from VT 53 trailhead
Mount Moosalamoo	2.4	/	/	/				Scenic vistas
North Branch	2.8	/		/				Waterfalls
Oak Ridge	8.3	/	•	1				Northern access
Rattlesnake Cliff	2.1	1		1				Seasonal closure (MarAug.) on side trail to protect Peregrine falcons
Ridge	3.5	1				1		
Robert Frost Interpretive	0.9	1		1	/			Features R. Frost poems
Rocky Point Interpretive	1.6	1		1				Scenic loop around Silver Lake
Silver Lake	1.6	/	/	/		1	/	Scenic vista from Lenny's Lookout side trail
Sucker Brook Historic	1.5	/	/	/	/			Portion concurrent with Catamount Trail
Voter Brook Connector	0.1	1		1				Scenic vista
Widow's Clearing	3.0	1		1	/			Concurrent with Catamount Trail
WATER TOWER	TRAI	L NI	ETW	ORI	(
Afternoon Delight	0.5	/		/	/			
Connector	0.1	/	/	/	/		/	
Crosswalk	0.4	/		/	/			
North Star	0.9	/		/	/			
Sundown	1.0	/	/	/	/		/	
Trepidation	0.3	/		1	/			
✓ Entire trail managed for use								

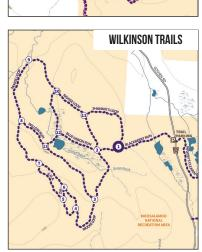
Only portion of trail managed for use

WATER TOWER Trails	PARKING D	ROBEI FROST WA	RT YSIDE
	ADDESINA S	G ROBERT FROST L	PLAND
Mare unpown		1	
	A Line		
17	B AFTERNOOP	WATE	
MOOSALAMOO NATIONAL		da	











All	
_	
	Lai
	7
No.	1
<i>y</i>	
	_

FALLS OF LANA



09\$......ylims1 169y-l 3-year individual.....laubivibni 189v-5 2-year individual 1-year individual40 your check. the form below with Or, complete and mail to pay by credit card. for more information and (nioį\pro.oomalasooM (scan the QR code or Visit our website

MOUNTAIN BIKE

0.4

2.0

0.3

0.6

BE A MEMBER

TRAIL NAME

WILKINSON TRAIL NETWORK

Beaver Pond Crossing

Blackberry Run

Blue Heron Run

Shannie's Loop


Moose Loop

Willow Run



Off\$......ljimsi 159y-2

	CITY/STATE/ZIP
	STREET
	HAME 3MAN
091\$	ylime1 1s9y-č
0914	Aliency reon 2



Moosalamoo

9 A O . O O M A J A S O O M

execdir.moosalamoo@gmail.com

PO Box 148, Brandon, VT 05733

Moosalamoo Association

Mail checks to:





HONSE









other non-profit organizations.

125

for matching grants from federal, state, and

maintaining, and redeveloping existing ones.

through projects such as building new trails,

Association through an annual membership

of MNRA, consider supporting Moosalamoo If you appreciate the beauty and accessibility

MOOSALAMOO ASSOCIATION

BLUEBERRY HILL RECREATION AREA

(Get Treking Guide at Blueberry Hill Inn)

Maps Available at Blueberry Hill Outdoor Center

RECREATE AT YOUR OWN RISH Blueberry Hill OC is a non-profit

Salisbury

us protect, maintain, and improve access

or donation. Your membership will help

You'll also help Moosalamoo Association qualify









Mucherry Hill VERMONT The Late 1975 BIKE 2 BI

Your inn for all seasons

VT Rte 125 in the north to Rte 73 in the south. The region stretches from the western slopes

summer home and enjoying his poems along footsteps of Robert Frost while visiting his last streams. Enjoy wilderness solitude or retrace the forests, waterfalls, and secluded lakes and mountain vistas, hardwood and softwood Take in the spectacular scenery with expansive

wildlife and bird watching, and more.

Providing more than 70 miles of wellheart of the Green Mountain National Forest. National Recreation Area is a treasure in the For outdoor enthusiasts, Vermont's Moosalamoo

> PRESERVING THE SPIRIT CONSERVING THE LAND.

TNOMRAY AARA NOITAARDAR JANOITAN

SNOWMOBILE HORSEBACK F

NOTES

Shortcut to the cliffs

To Sugar Hill Reservoir

SNOWSHOE

XC SKI

00.4° Price of map:

TRAIL NAME

Aunt Jenny

Brooks Rd

Chandler Ridge Goshen

Goshen Dam

Hogback

Loop

4.0

XC skiing, snowshoeing, horseback riding, many opportunities for hiking, mountain biking, gentle slopes – the 16,000 acre area provides maintained trails - traversing rugged cliffs and

located, east to Lake Dunmore, and from Scenic of the Creen Mountains, where the Long Trail is the mile-long Robert Frost Interpretive Trail.